

Rating Area Map Book Ashburton District Council 2024

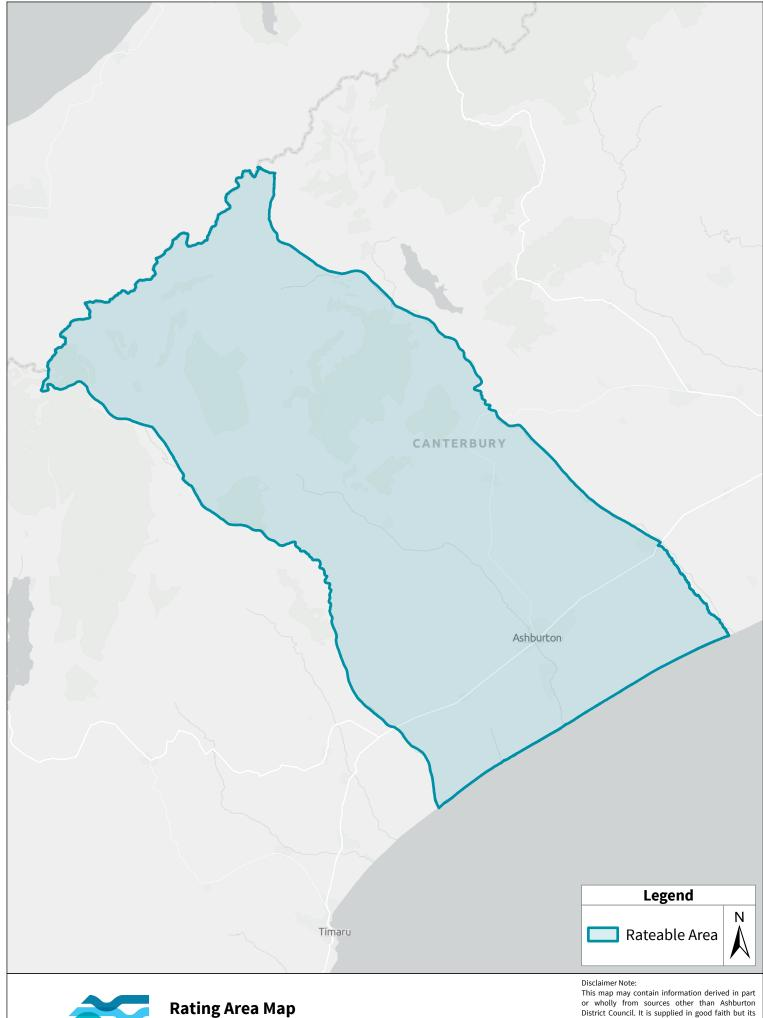


Table of Contents

Rating Area Maps	Page No.
General Rate, Roading Rate, UAGC	1
Rural Amenity Rate	2
Stockwater Rate	3
Ashburton CBD Waste Collection	4
Ashburton CBD Footpath Cleaning Rate	5
Ashburton Waste Collection Rate	6
Ashburton Urban Amenities Rate; Ashburton Business Amenities Rate	7
Ashburton Wastewater Rate	8
Ashburton Water Supply	9
Barrhill Water Supply Loan Rate	10
Chertsey Waste Collection Rate	11
Chertsey Water Supply Rate	12
Dromore Water Supply Rate	13
Fairton Water Supply Rate	14
Hakatere Water Supply Rate	15
Hinds Stormwater Rate	16
Hinds Waste Collection Rate	17
Hinds Water Supply Rate	18
Lake Clearwater Waste Collection Rate	19
Lyndhurst Water Supply Loan Rate	20
Methven Amenity Rate; Methven Business Amenity Rate	21
Methven Community Board Rate	22
Methven Waste Collection Rate	23
Methven Wastewater Rate	24
Methven Water Supply Rate	25



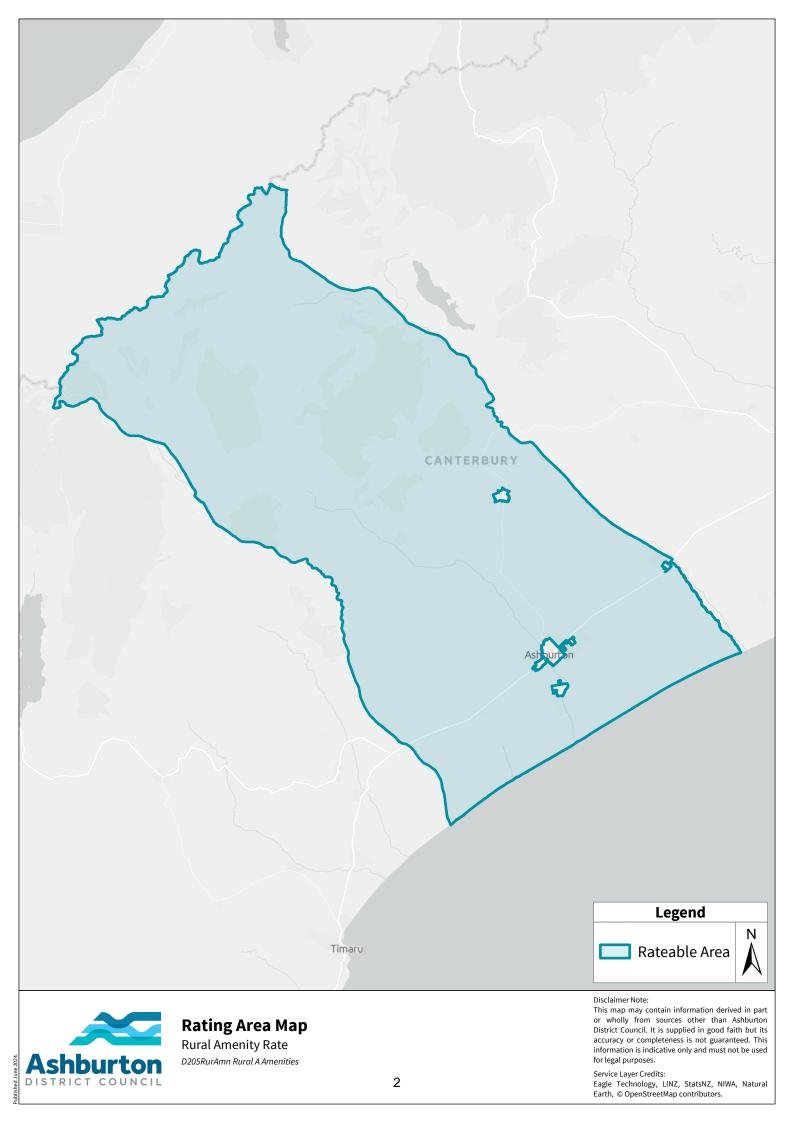
Methven-Springfield Water Supply Rate	26
Montalto Water Supply Rate	27
Rakaia Amenity Rate; Rakaia Business Amenity Rate	28
Rakaia Waste Collection Rate	29
Rakaia Wastewater Rate; Rakaia Wastewater Loan Rate	30
Rakaia Water Supply Rate	31
Rangitata Huts Waste Collection Rate	32
Mayfield Water Supply Rate	33
Mayfield Waste Collection Rate	34
Mt Somers Water Supply Rate	35
Mt Somers Waste Collection Rate	36

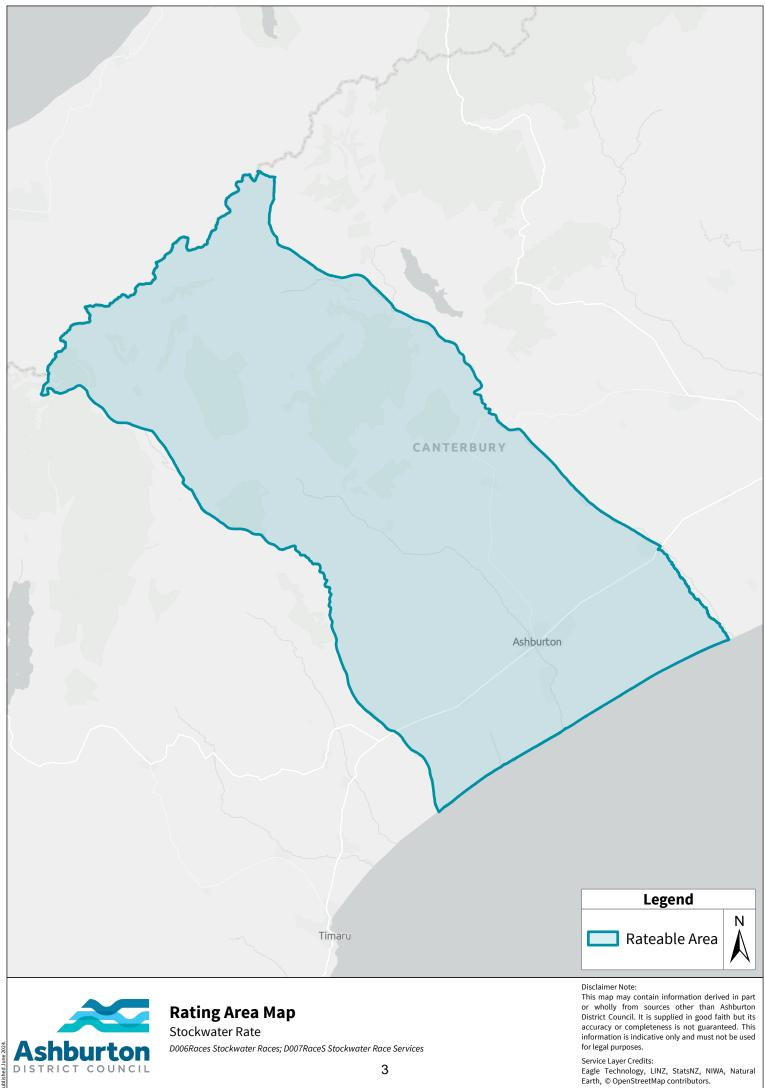


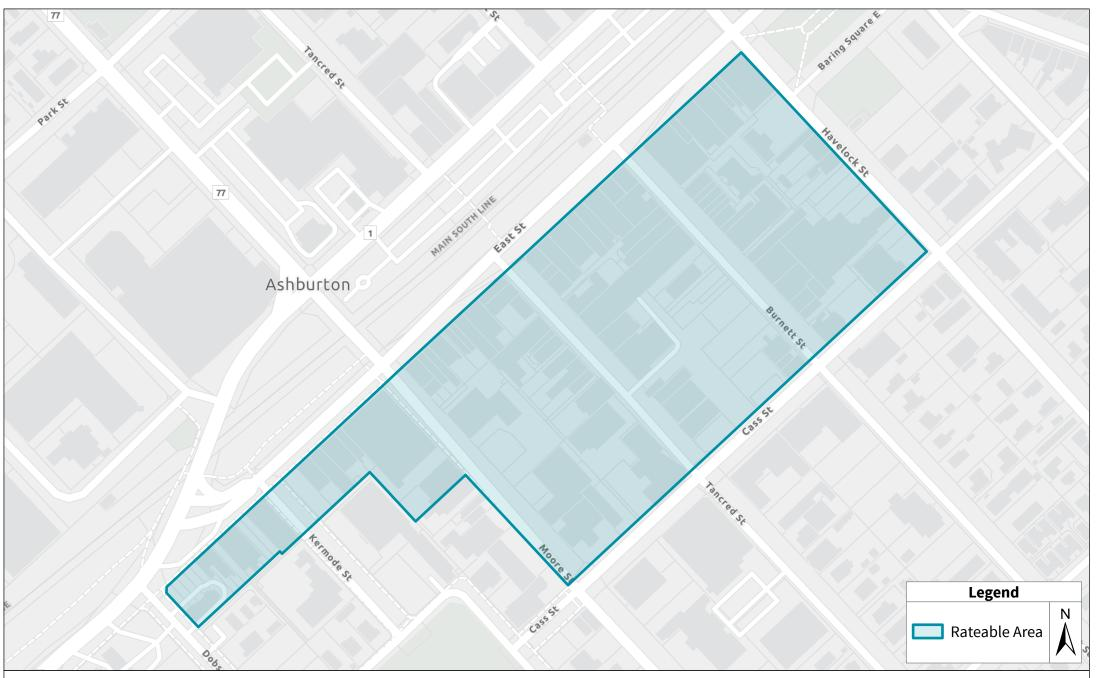
On 0 COUNCIL С Т.

DI S RI

General Rate; Roading Rate; Uniform Annual General Charge D001GenRat General Rate; D003RoadRt Roading Rate; D116UAGC Uniform Annual General Charge Discialmer Note: This map may contain information derived in part or wholly from sources other than Ashburton District Council. It is supplied in good faith but its accuracy or completeness is not guaranteed. This information is indicative only and must not be used for legal purposes.



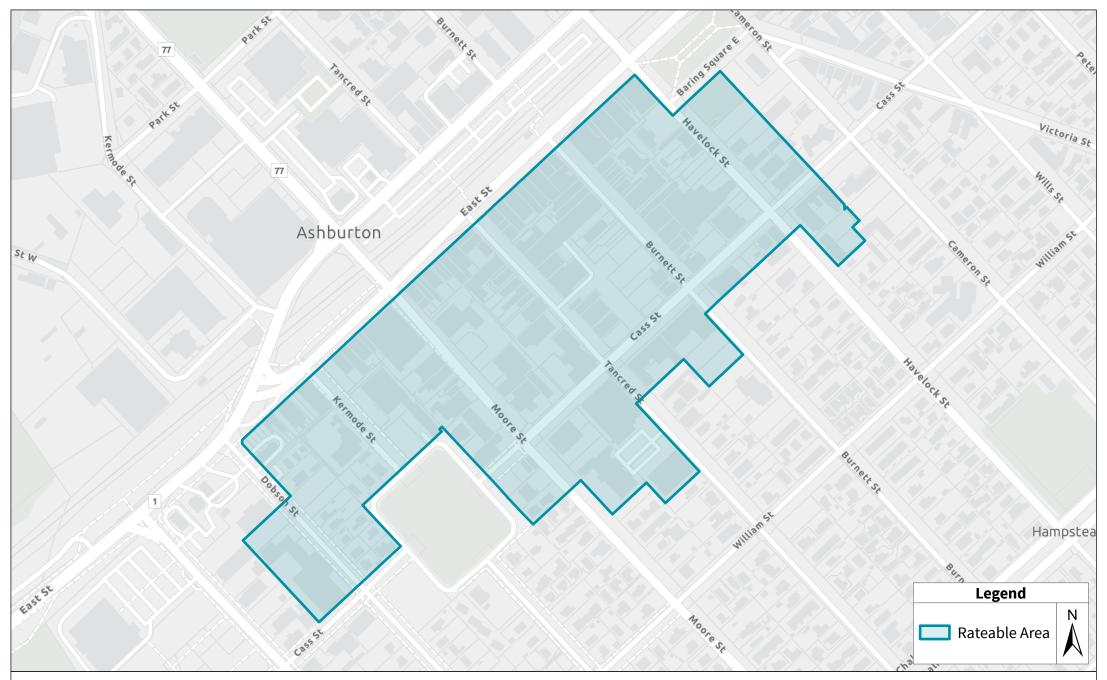






Rating Area Map Ashburton CBD Waste Collection D123CBDWC Ashburton CBD Waste Collection Disclaimer Note:

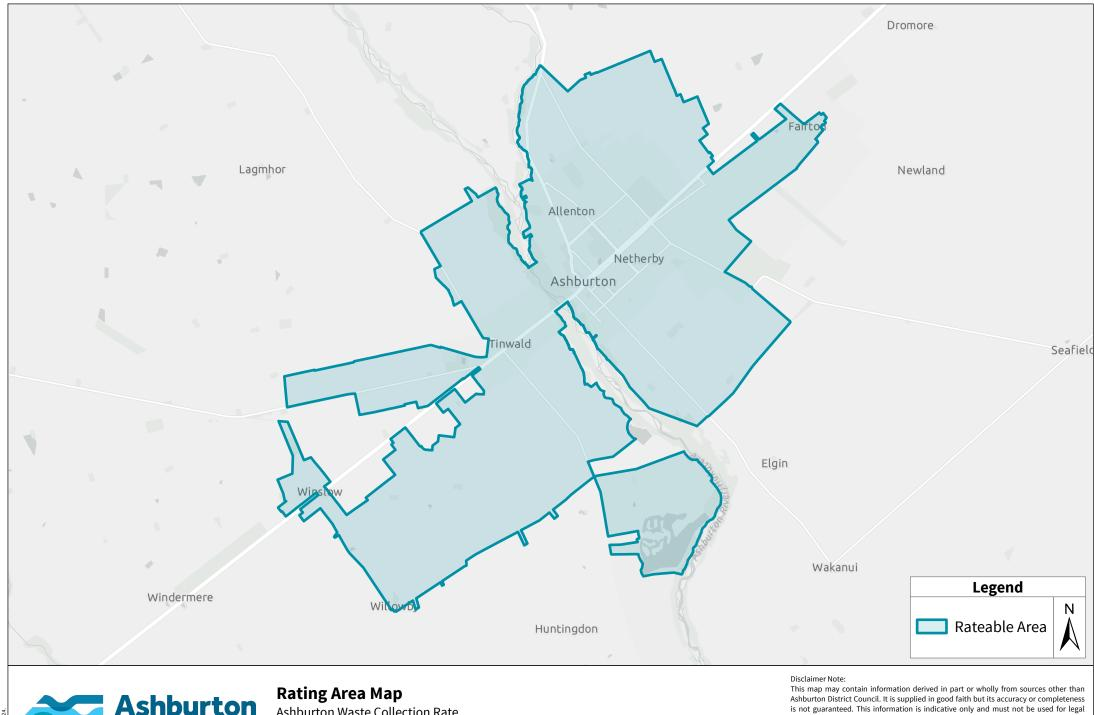
This map may contain information derived in part or wholly from sources other than Ashburton District Council. It is supplied in good faith but its accuracy or completeness is not guaranteed. This information is indicative only and must not be used for legal purposes.





Rating Area Map Ashburton CBD Footpath Cleaning Rate D126InnCBD Ashburton Inner CBD Street Clean Disclaimer Note:

This map may contain information derived in part or wholly from sources other than Ashburton District Council. It is supplied in good faith but its accuracy or completeness is not guaranteed. This information is indicative only and must not be used for legal purposes.



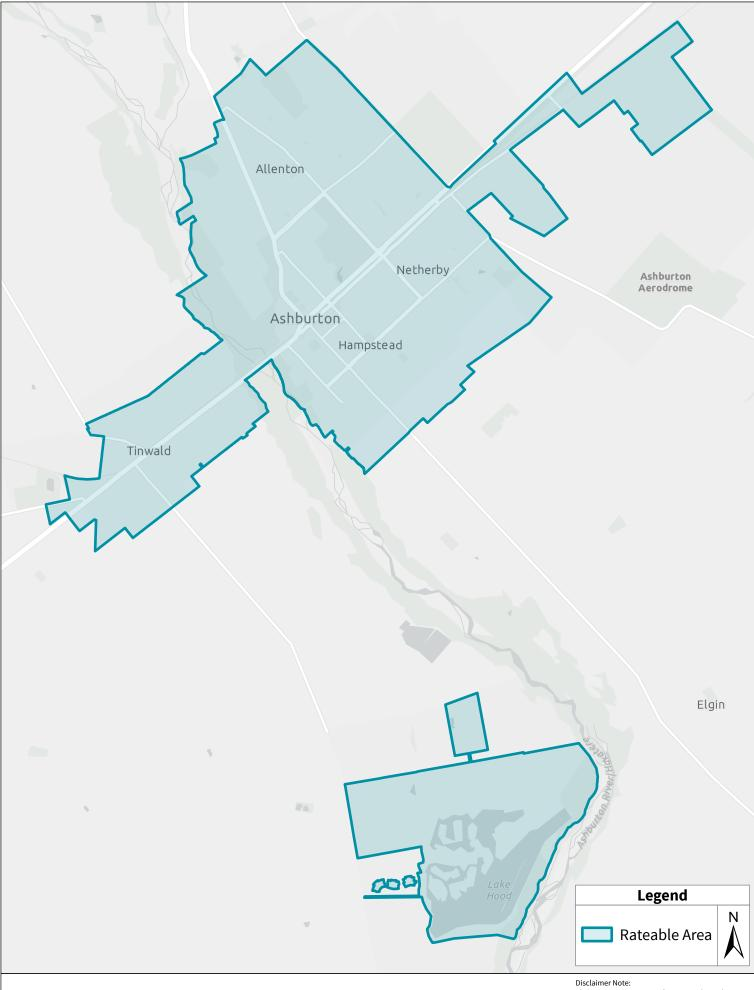
STRICT COUNCIL D

Ashburton Waste Collection Rate

D122AshWC Ashburton Waste Collection; D130AshWCE Ashburton Waste Collection - Extended 6

Service Layer Credits:

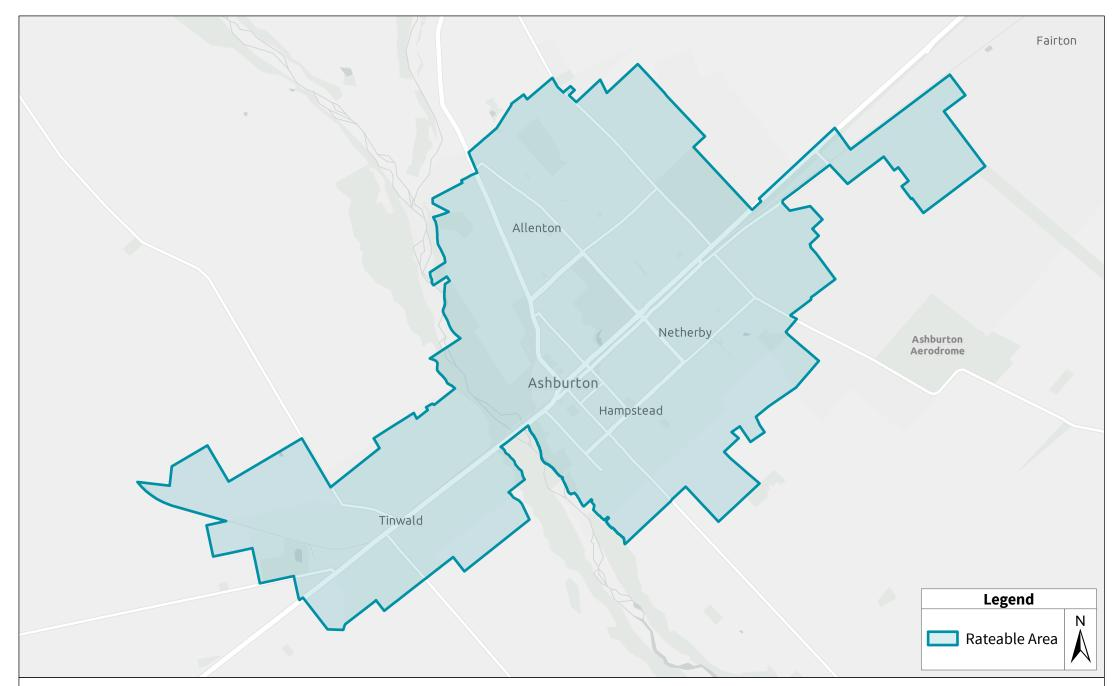
purposes.





Ashburton Urban Amenity Rates; Ashburton Business Amenity Rates

D113AshBus Ashburton Business Amenity; D115AmnUrb Ashburton Urban Amenity; D051LHBusA Lake Hood Business Amenity; D119AmnLH Ashburton Urban Amenity 7 This map may contain information derived in part or wholly from sources other than Ashburton District Council. It is supplied in good faith but its accuracy or completeness is not guaranteed. This information is indicative only and must not be used for legal purposes.





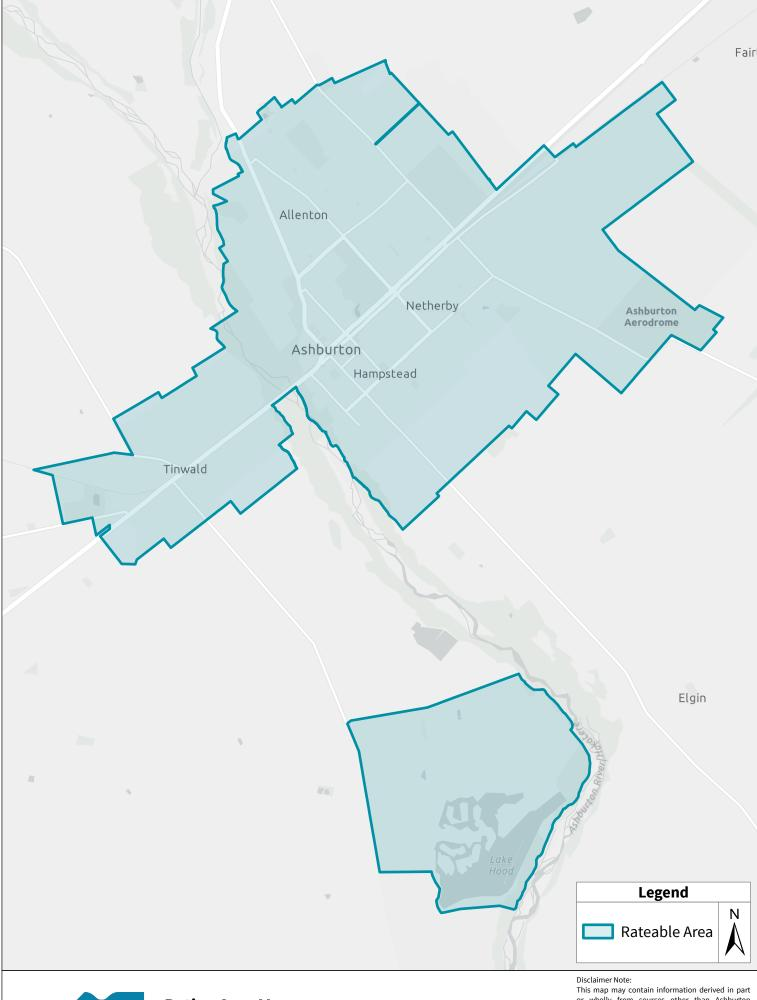
Ashburton Wastewater Rate

D120WWCon Ashburton Wastewater Connected; D121WWSer Ashburton Wastewater Serviceable; D125AWWPan Ashburton Wastewater Pans 8

Disclaimer Note:

This map may contain information derived in part or wholly from sources other than Ashburton District Council. It is supplied in good faith but its accuracy or completeness is not guaranteed. This information is indicative only and must not be used for legal purposes.

Service Layer Credits:





Rating Area Map Ashburton Water Supply

D117WSCon Ashburton Water Supply Connected; D118WSSer Ashburton Water Supply Serviceable; D052LHWCon Lake Hood Water Supply Connected; D053LHWSer Lake Hood Water Supply Serviceable 9 This map may contain information derived in part or wholly from sources other than Ashburton District Council. It is supplied in good faith but its accuracy or completeness is not guaranteed. This information is indicative only and must not be used for legal purposes.





Rating Area Map Barrhill Water Supply Loan Rate D253BVWLn Barrhill Village Water Loan Repayment Connected

10

Disclaimer Note:

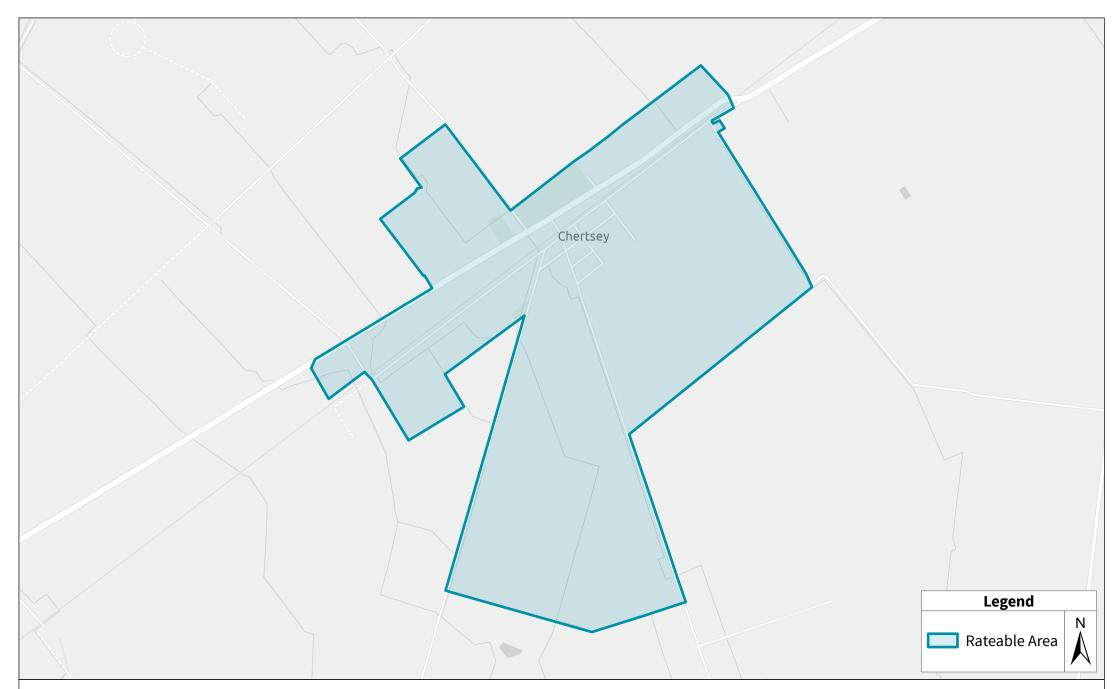
This map may contain information derived in part or wholly from sources other than Ashburton District Council. It is supplied in good faith but its accuracy or completeness is not guaranteed. This information is indicative only and must not be used for legal purposes.





Rating Area Map Chertsey Waste Collection Rate D210CherWC Chertsey Waste Collection Disclaimer Note:

This map may contain information derived in part or wholly from sources other than Ashburton District Council. It is supplied in good faith but its accuracy or completeness is not guaranteed. This information is indicative only and must not be used for legal purposes.



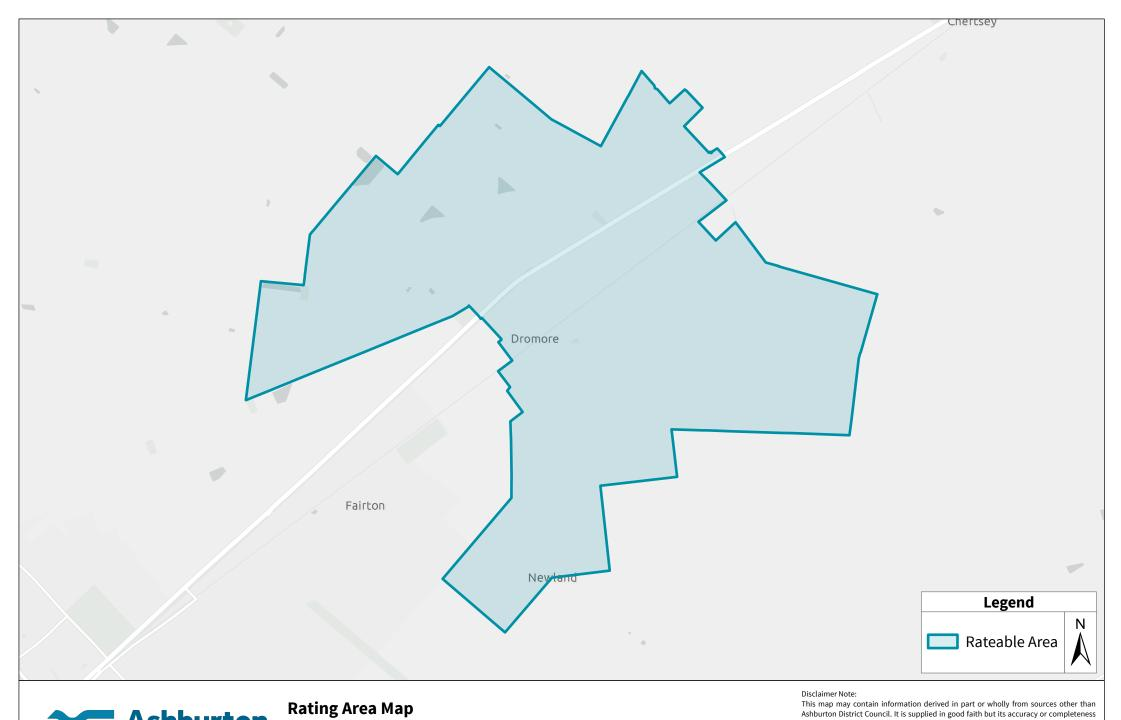


Rating Area Map Chertsey Water Supply Rate

D036CWSCon Chertsey Water Supply Connected; D039CWSSer Chertsey Water Supply Serviceable $12\,$

Disclaimer Note:

This map may contain information derived in part or wholly from sources other than Ashburton District Council. It is supplied in good faith but its accuracy or completeness is not guaranteed. This information is indicative only and must not be used for legal purposes.



Ashburton

Rating Area Map

Dromore Water Supply Rate

D046DWSCon Dromore Water Supply Connected; D226DWSSer Dromore Water Supply Serviceable $13\,$

Service Layer Credits:

purposes.

Eagle Technology, LINZ, StatsNZ, NIWA, Natural Earth, © OpenStreetMap contributors.

is not guaranteed. This information is indicative only and must not be used for legal



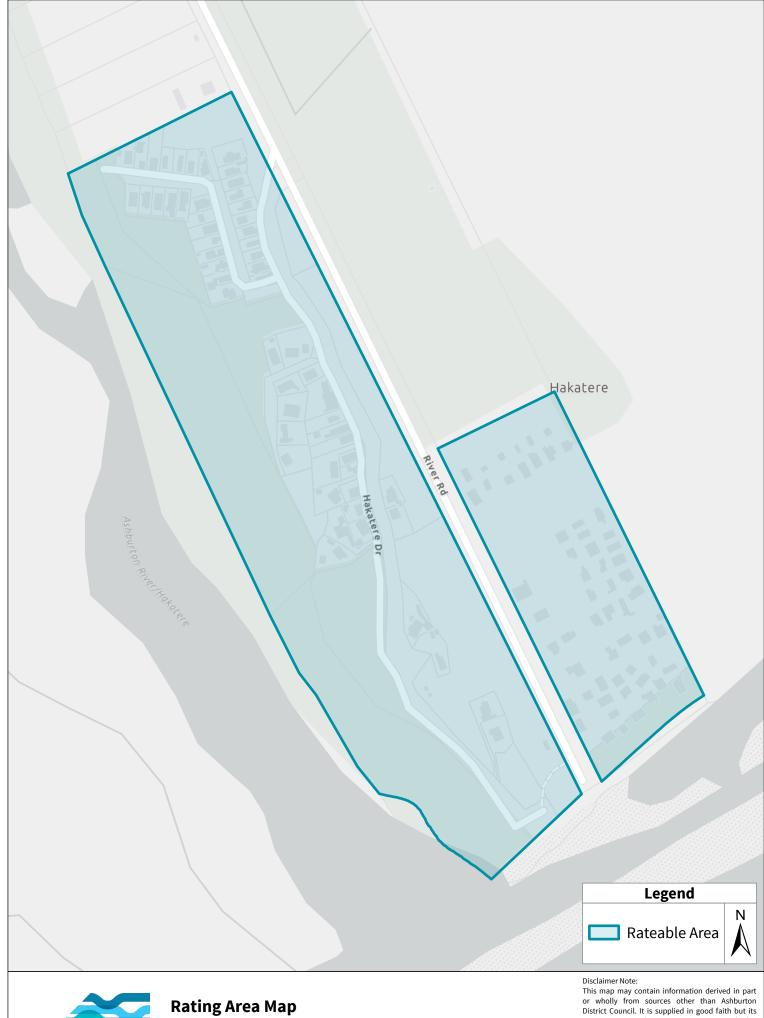


Fairton Water Supply Rate

D029FWSSer Fairton Water Supply Serviceable; D030FWSCon Fairton Water Supply Connected $14\,$

Disclaimer Note:

This map may contain information derived in part or wholly from sources other than Ashburton District Council. It is supplied in good faith but its accuracy or completeness is not guaranteed. This information is indicative only and must not be used for legal purposes.

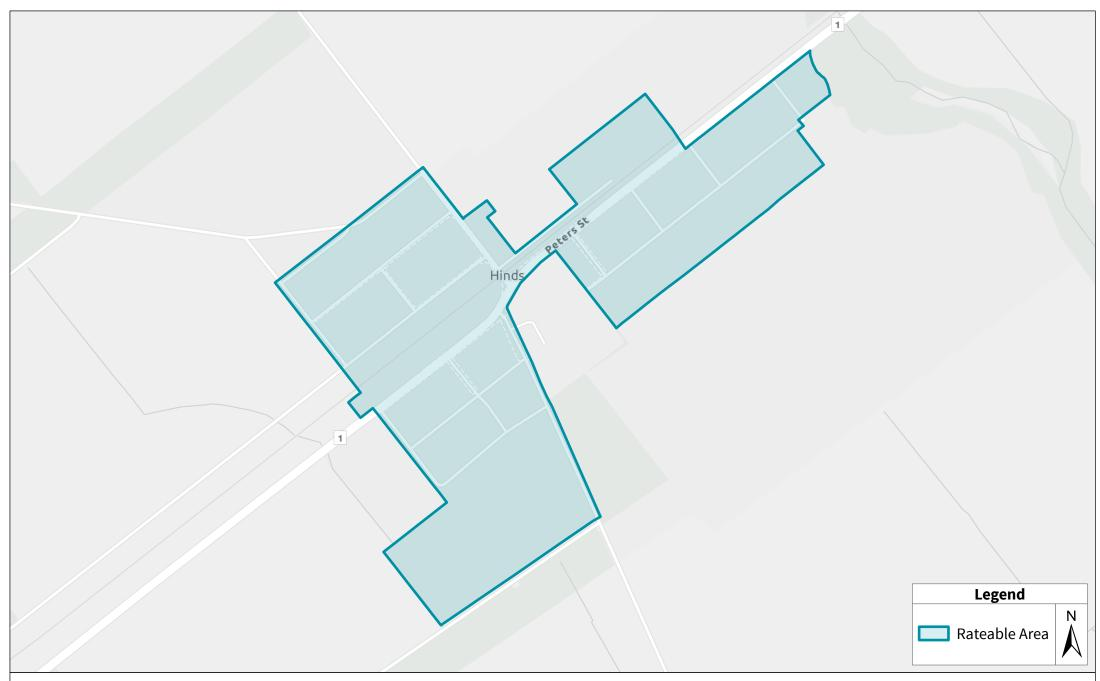




^oublished.

Rating Area Map Hakatere Water Supply Rate D045HWSCon Hakatere Water Supply Connected; D221HKWSer Hakatere Water Supply Serviceable

accuracy or completeness is not guaranteed. This information is indicative only and must not be used for legal purposes. Service Layer Credits: Eagle Technology, LINZ, StatsNZ, NIWA, Natural Earth, © OpenStreetMap contributors.



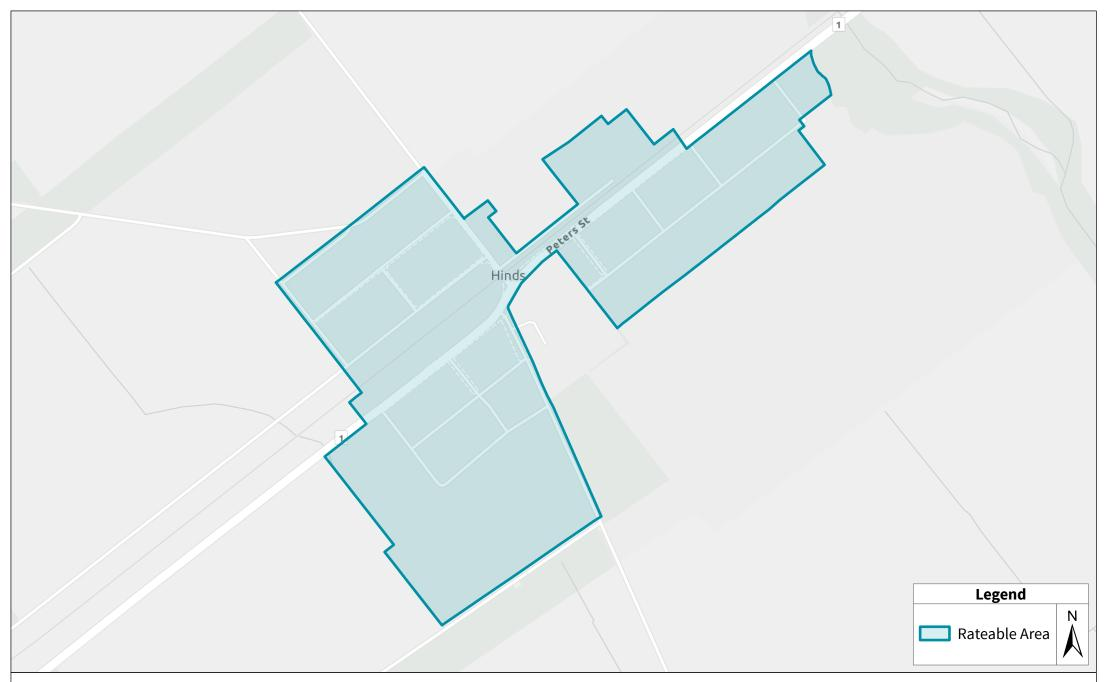


Rating Area Map Hinds Stormwater Rate

D034HinSW Hinds Stormwater Connected

Disclaimer Note:

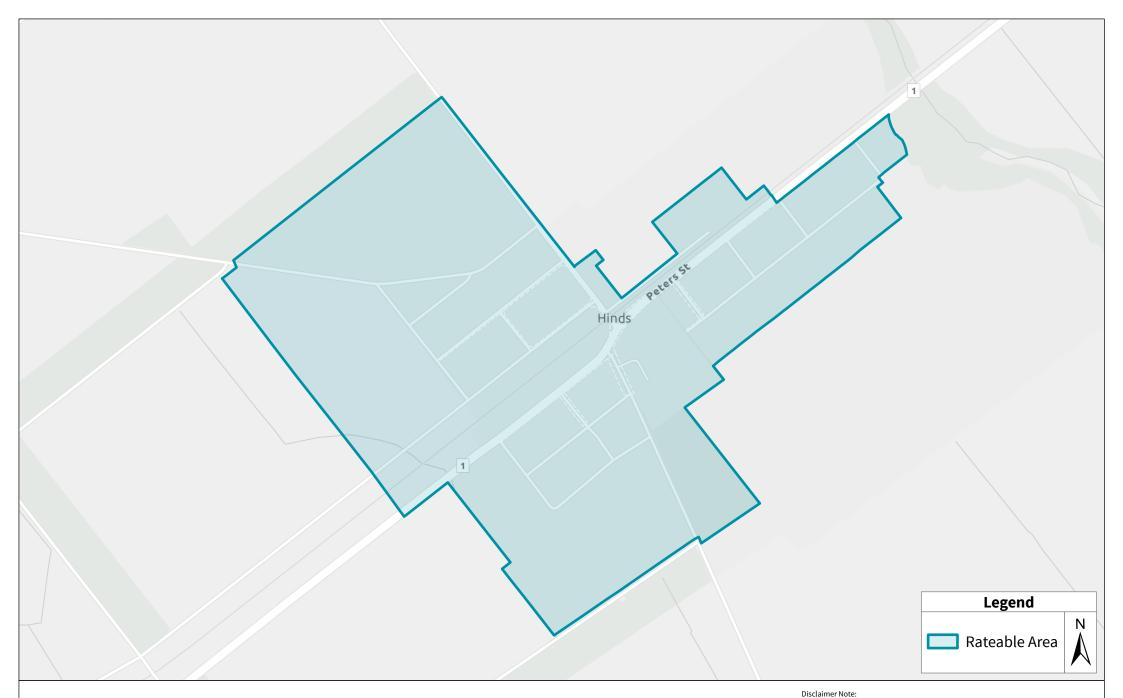
This map may contain information derived in part or wholly from sources other than Ashburton District Council. It is supplied in good faith but its accuracy or completeness is not guaranteed. This information is indicative only and must not be used for legal purposes.





Rating Area Map Hinds Waste Collection Rate Disclaimer Note:

This map may contain information derived in part or wholly from sources other than Ashburton District Council. It is supplied in good faith but its accuracy or completeness is not guaranteed. This information is indicative only and must not be used for legal purposes.



Ashburton

Rating Area Map

Hinds Water Supply Rate

D032HWSCon Hinds Water Supply Connected; D213HWSSer Hinds Water Supply Serviceable $$18\!$

This map may contain information derived in part or wholly from sources other than Ashburton District Council. It is supplied in good faith but its accuracy or completeness is not guaranteed. This information is indicative only and must not be used for legal purposes.

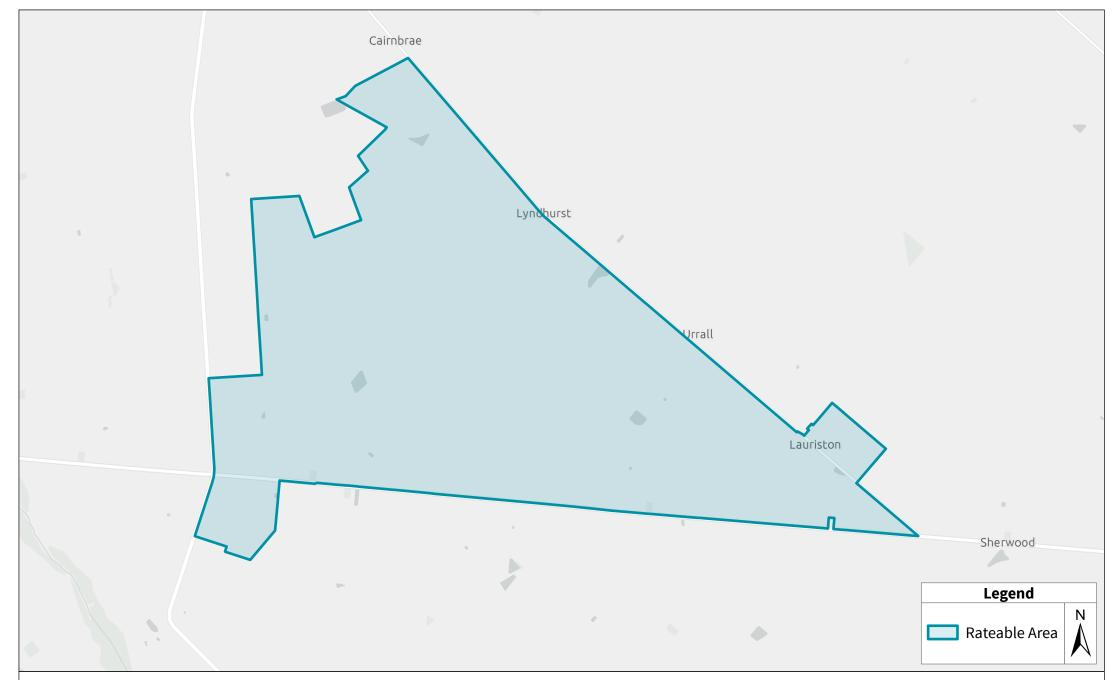
Service Layer Credits:





Rating Area Map Lake Clearwater Waste Collection Rate D219LCWst Lake Clearwater Waste Collection Disclaimer Note:

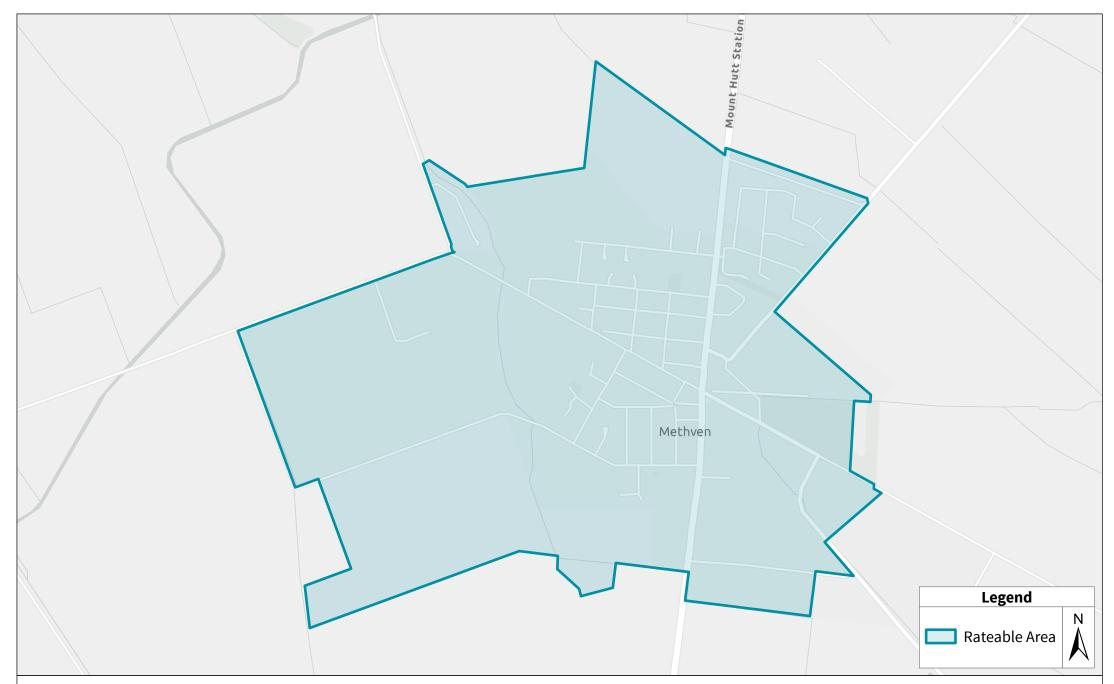
This map may contain information derived in part or wholly from sources other than Ashburton District Council. It is supplied in good faith but its accuracy or completeness is not guaranteed. This information is indicative only and must not be used for legal purposes.





Rating Area Map Lyndhurst Water Supply Loan Rate D060LyndW Lyndhurst Water Supply Loan Disclaimer Note:

This map may contain information derived in part or wholly from sources other than Ashburton District Council. It is supplied in good faith but its accuracy or completeness is not guaranteed. This information is indicative only and must not be used for legal purposes.





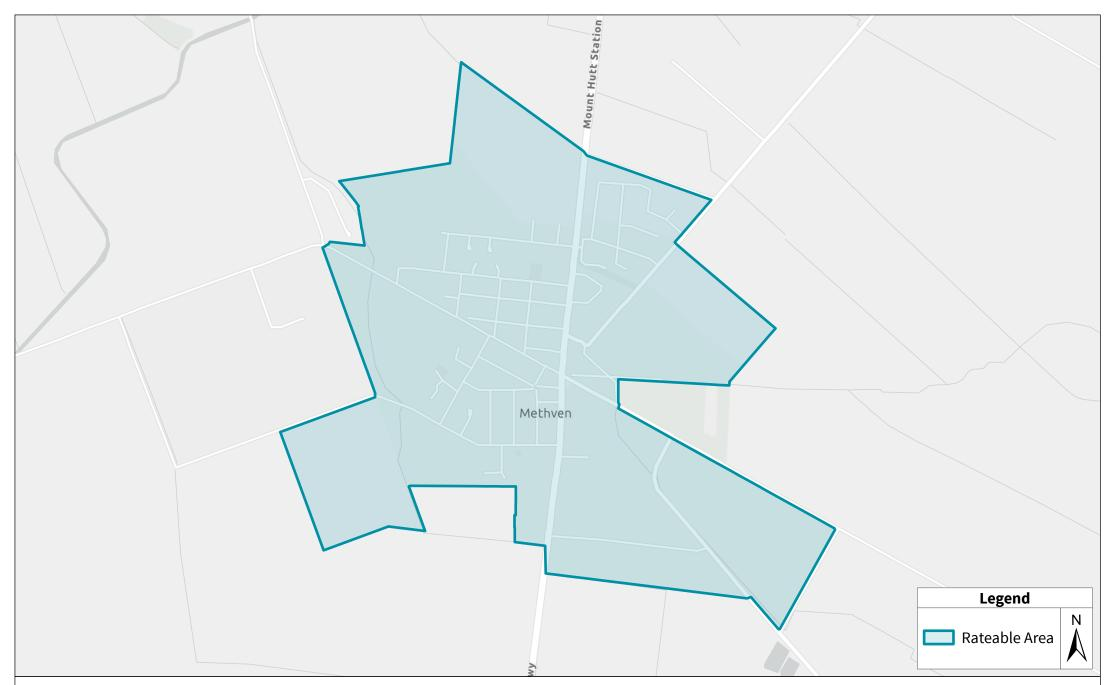
Methven Amenity Rate; Methven Business Amenity Rate

D237MStWtr Methven Amenity Rate; D239MBusAm Methven Business Amenity; D254MtHutt Mt Hutt Memorial Hall 21

Disclaimer Note:

This map may contain information derived in part or wholly from sources other than Ashburton District Council. It is supplied in good faith but its accuracy or completeness is not guaranteed. This information is indicative only and must not be used for legal purposes.

Service Layer Credits:





Rating Area Map Methven Community Board Rate

D018MetBd2 Methven Community Board UAC

Disclaimer Note:

This map may contain information derived in part or wholly from sources other than Ashburton District Council. It is supplied in good faith but its accuracy or completeness is not guaranteed. This information is indicative only and must not be used for legal purposes.



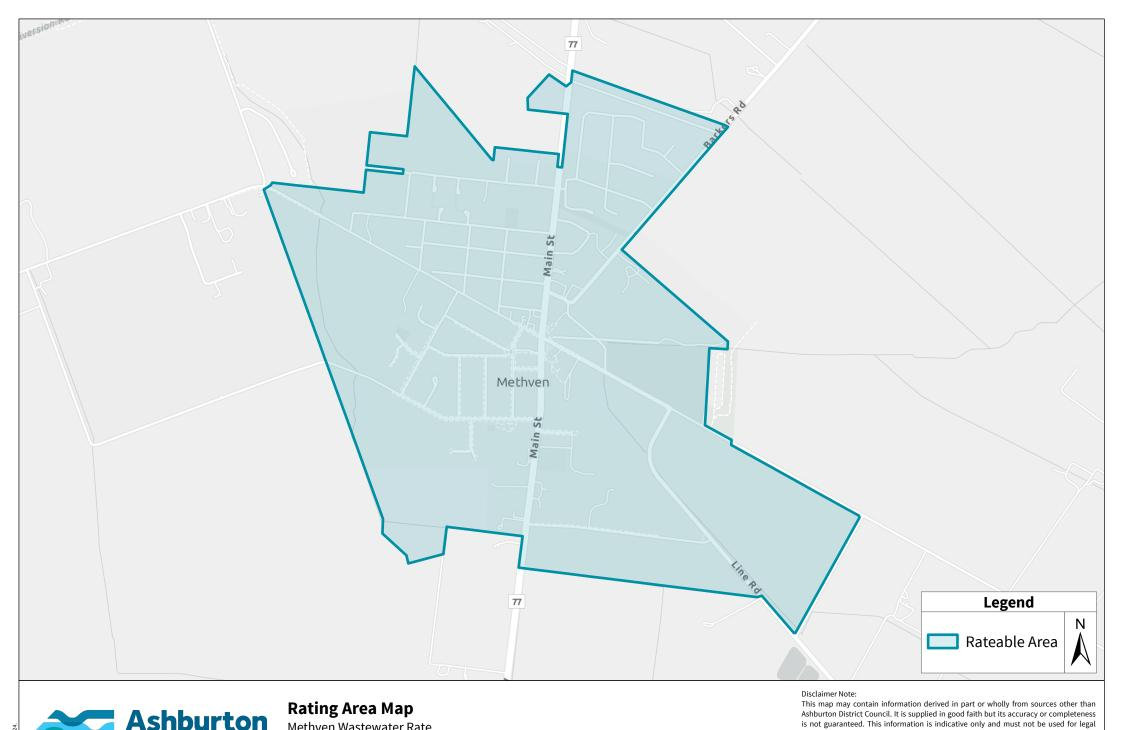


Rating Area Map Methven Waste Collection rate

D015MetWC Methven Waste Collection

Disclaimer Note:

This map may contain information derived in part or wholly from sources other than Ashburton District Council. It is supplied in good faith but its accuracy or completeness is not guaranteed. This information is indicative only and must not be used for legal purposes.

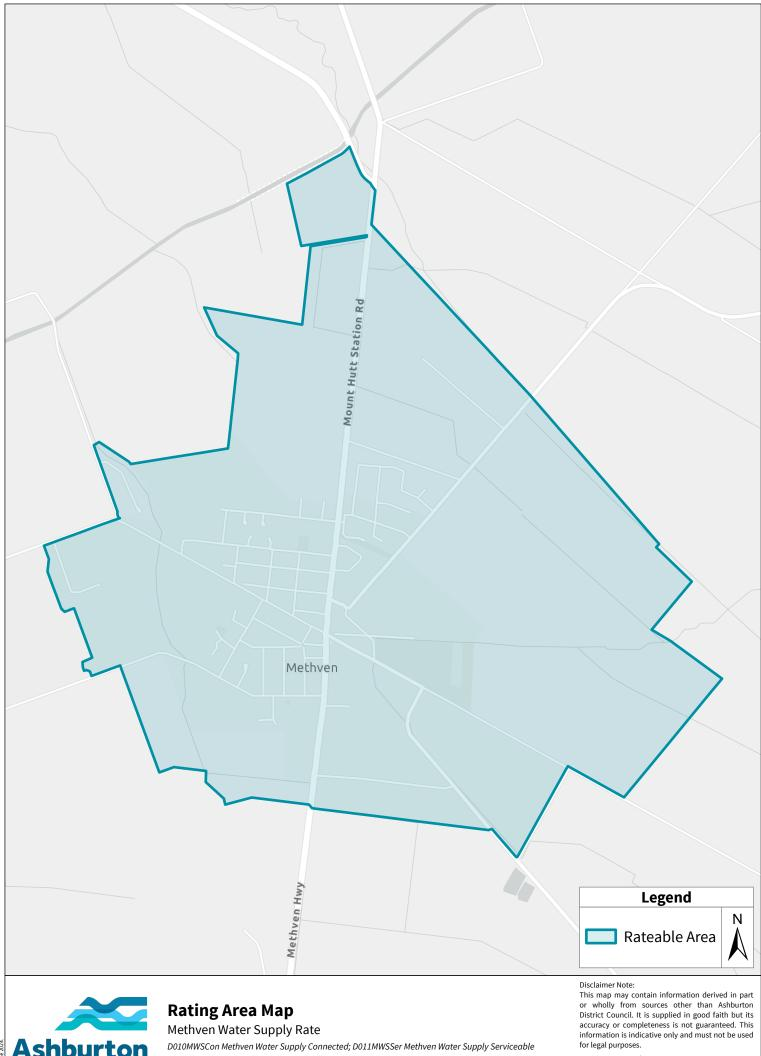




Methven Wastewater Rate

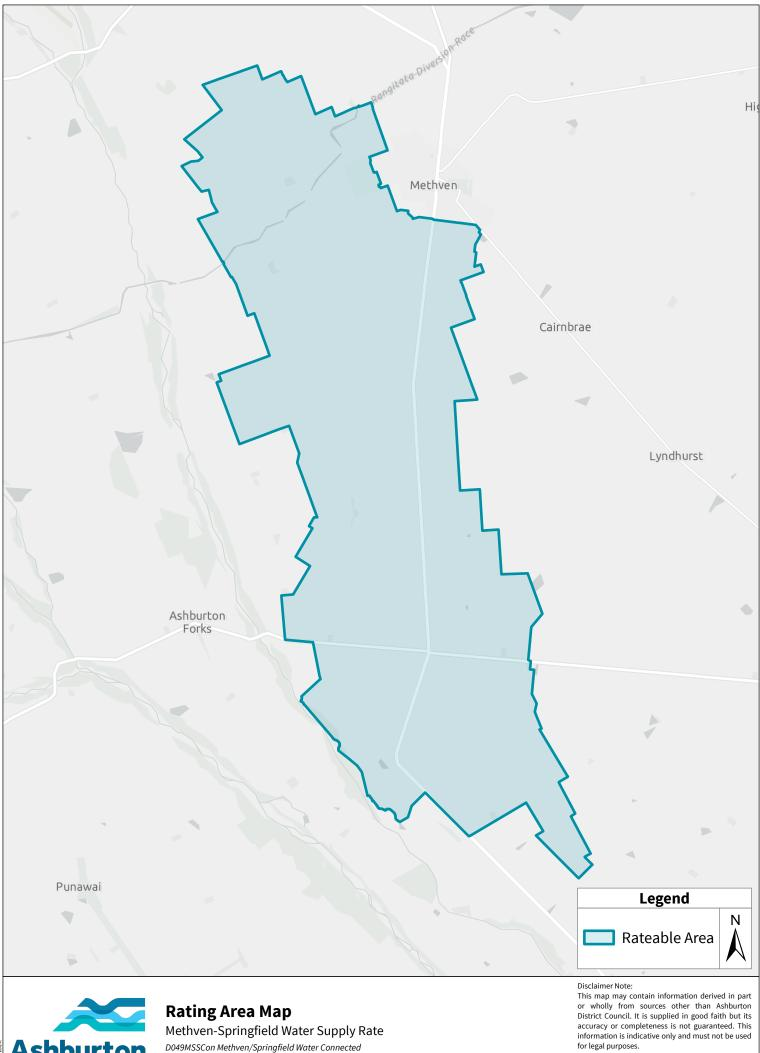
purposes. D013MWWCon Methven Wastewater Connected; D014MWWSer Methven Wastewater Serviceable; D241MWWPan Methven Wastewater Pans 24

Service Layer Credits:





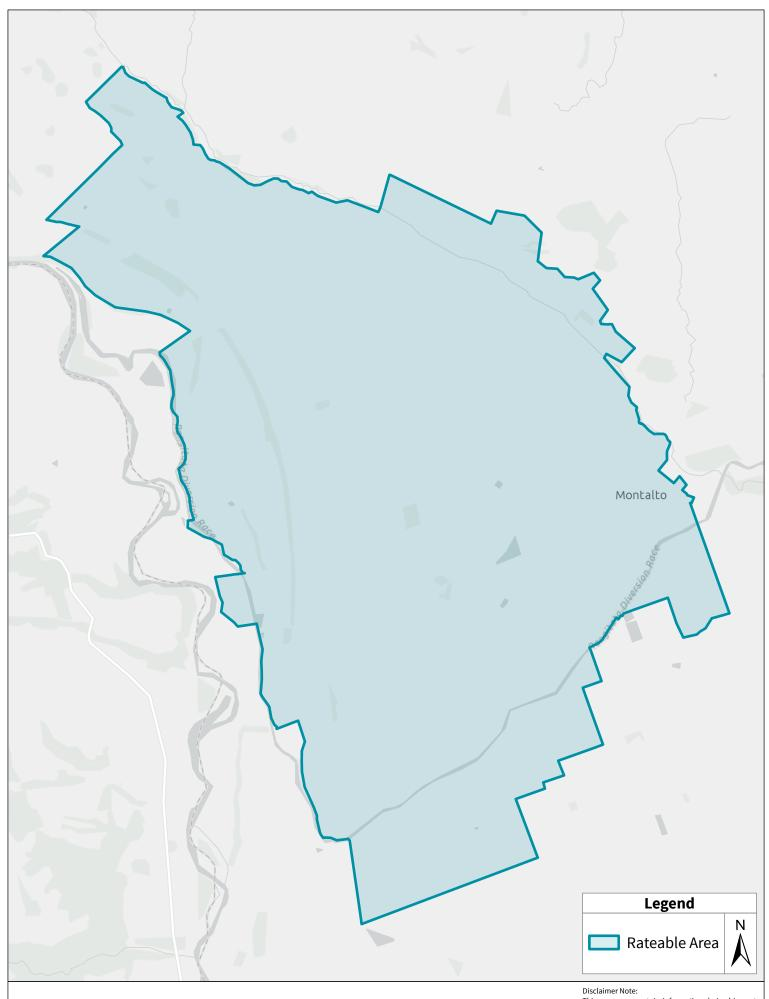
Rating Area Map Methven Water Supply Rate ${\it D010MWSCon\,Methven\,Water\,Supply\,Connected;\,D011MWSSer\,Methven\,Water\,Supply\,Serviceable}$



Methven-Springfield Water Supply Rate D049MSSCon Methven/Springfield Water Connected ton COUNCIL

RICT

DIS



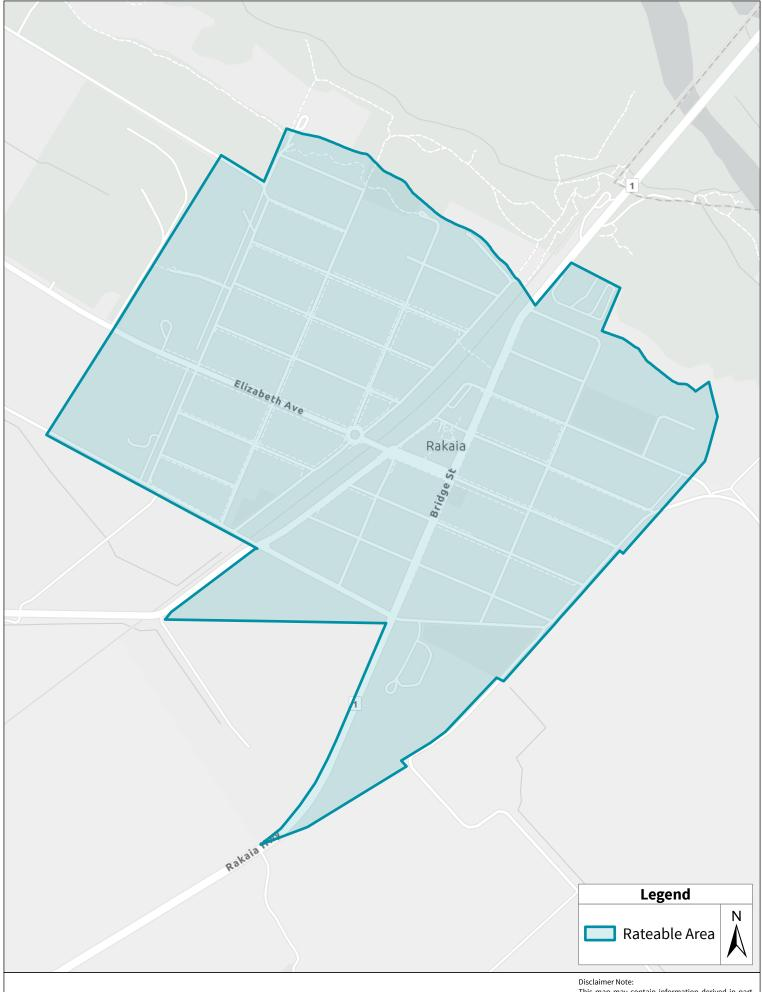


^oublished.

Rating Area Map Montalto Water Supply Rate D054MSWCon Montalto Water Connected; D057MSWRU Montalto Water

27

Usclaimer Note: This map may contain information derived in part or wholly from sources other than Ashburton District Council. It is supplied in good faith but its accuracy or completeness is not guaranteed. This information is indicative only and must not be used for legal purposes.

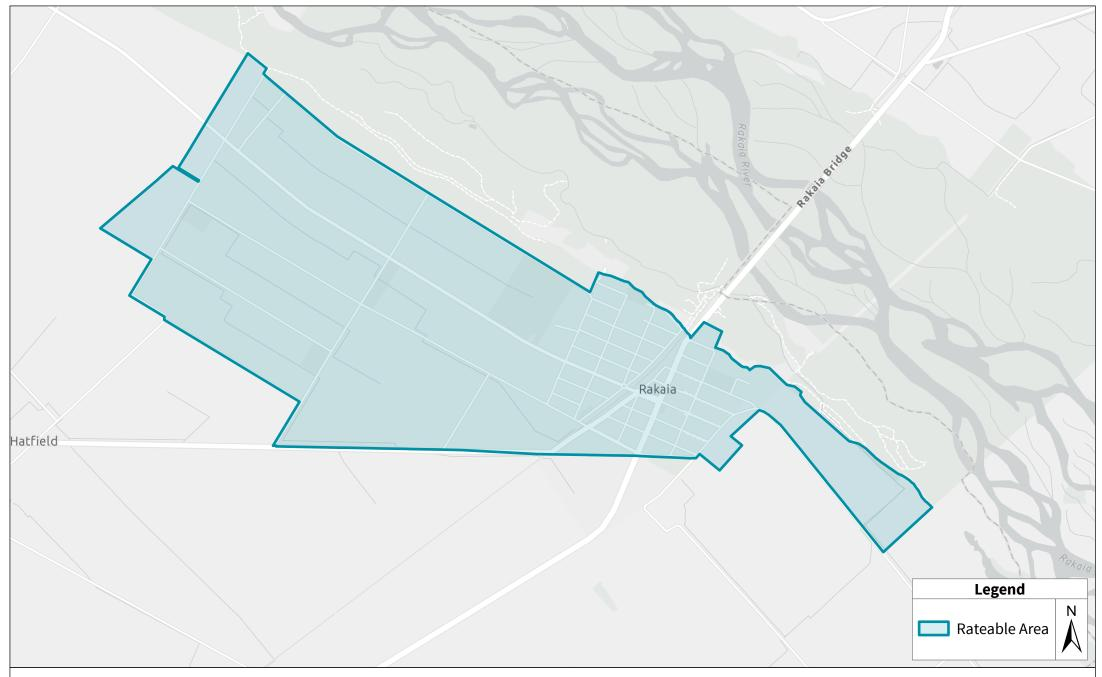


4 c On DIS COUNCIL RIC Τ.

Rating Area Map Rakaia Amenity Rate; Rakaia Business Amenity Rate

D027RakAmn Rakaia Amenities; D243RBAmn Rakaia Business Amenity

This map may contain information derived in part or wholly from sources other than Ashburton District Council. It is supplied in good faith but its accuracy or completeness is not guaranteed. This information is indicative only and must not be used for legal purposes.





Rating Area Map Rakaia Waste Collection Rate D025RakWC Rakaia Waste Collection Disclaimer Note:

This map may contain information derived in part or wholly from sources other than Ashburton District Council. It is supplied in good faith but its accuracy or completeness is not guaranteed. This information is indicative only and must not be used for legal purposes.





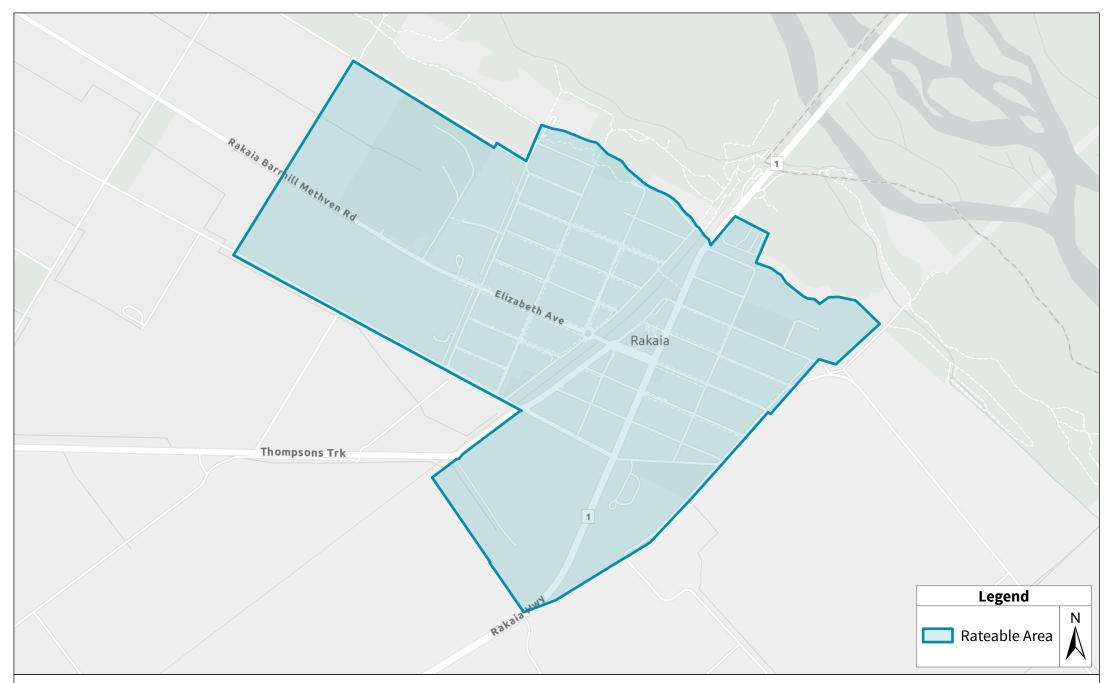
Rakaia Wastewater Rate; Rakaia Wastewater Loan Rate

D019RWWLn Rakaia Wastewater Loan Connected; D023RWWCon Rakaia Wastewater Connected; D024RWWSer Rakaia Wastewater Serviceable; D026RWWLn Rakaia Wastewater Loan Serviceable; D246R 🖗 Pan Rakaia Wastewater Pans

Disclaimer Note:

This map may contain information derived in part or wholly from sources other than Ashburton District Council. It is supplied in good faith but its accuracy or completeness is not guaranteed. This information is indicative only and must not be used for legal purposes.

Service Layer Credits:



Ashburton

Rating Area Map

Rakaia Water Supply Rate

D020RWSCon Rakaia Water Supply Connected; D021RWSSer Rakaia Water Supply Serviceable 31

Disclaimer Note:

This map may contain information derived in part or wholly from sources other than Ashburton District Council. It is supplied in good faith but its accuracy or completeness is not guaranteed. This information is indicative only and must not be used for legal purposes.

Service Layer Credits:



Wren

As bu ton DIS COUNCIL RICT

ublished.

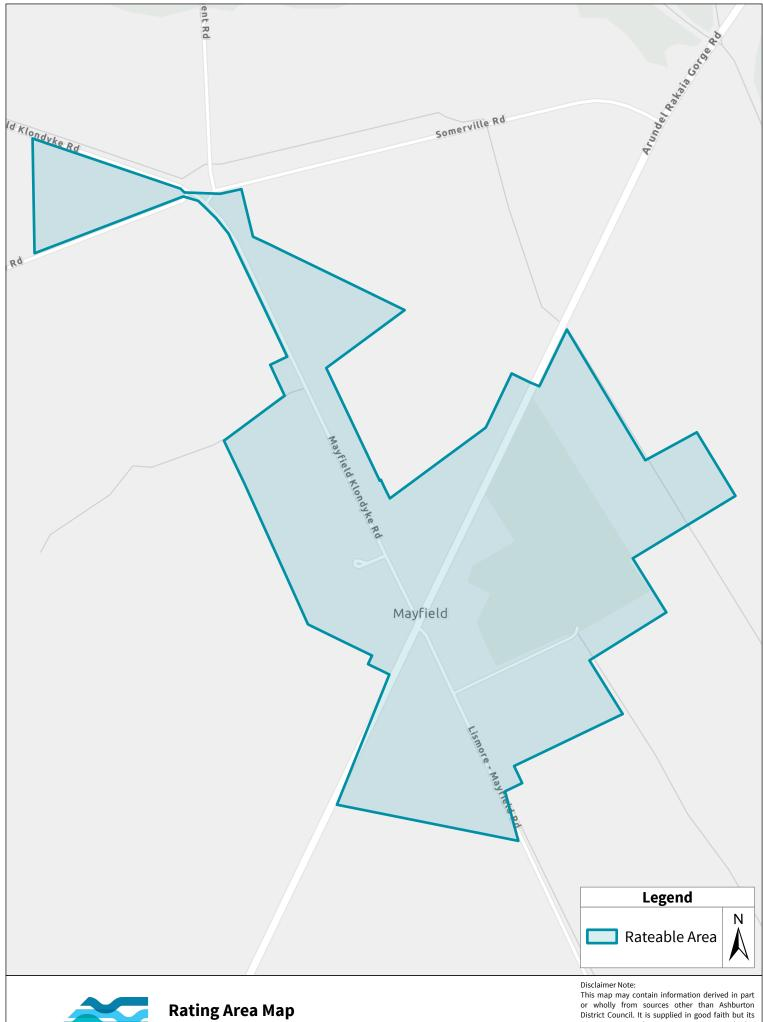
Rating Area Map Rangitata Huts Waste Collection Rate D218RHWstC Rangitata Huts Waste Collection

Disclaimer Note:

Usclaimer Note: This map may contain information derived in part or wholly from sources other than Ashburton District Council. It is supplied in good faith but its accuracy or completeness is not guaranteed. This information is indicative only and must not be used for legal purposes.

Service Layer Credits: Eagle Technology, LINZ, StatsNZ, NIWA, Natural Earth, © OpenStreetMap contributors.

Wrens Rd



Ashburton DISTRICT COUNCIL

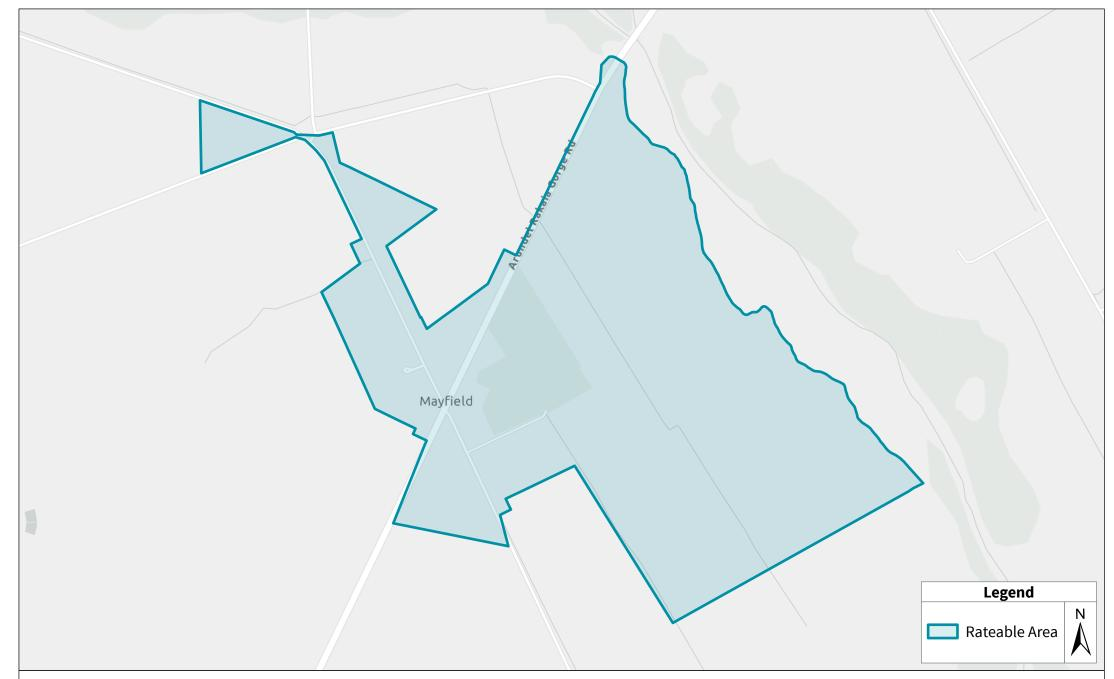
^oublished.

Rating Area Map Mayfield Water Supply Rate D044MWSCon Mayfield Water Supply Connected; D216MWSSer Mayfield Water Supply Serviceable

accuracy or completeness is not guaranteed. This information is indicative only and must not be used for legal purposes. Service Layer Credits:

Eagle Technology, LINZ, StatsNZ, NIWA, Natural Earth, © OpenStreetMap contributors.

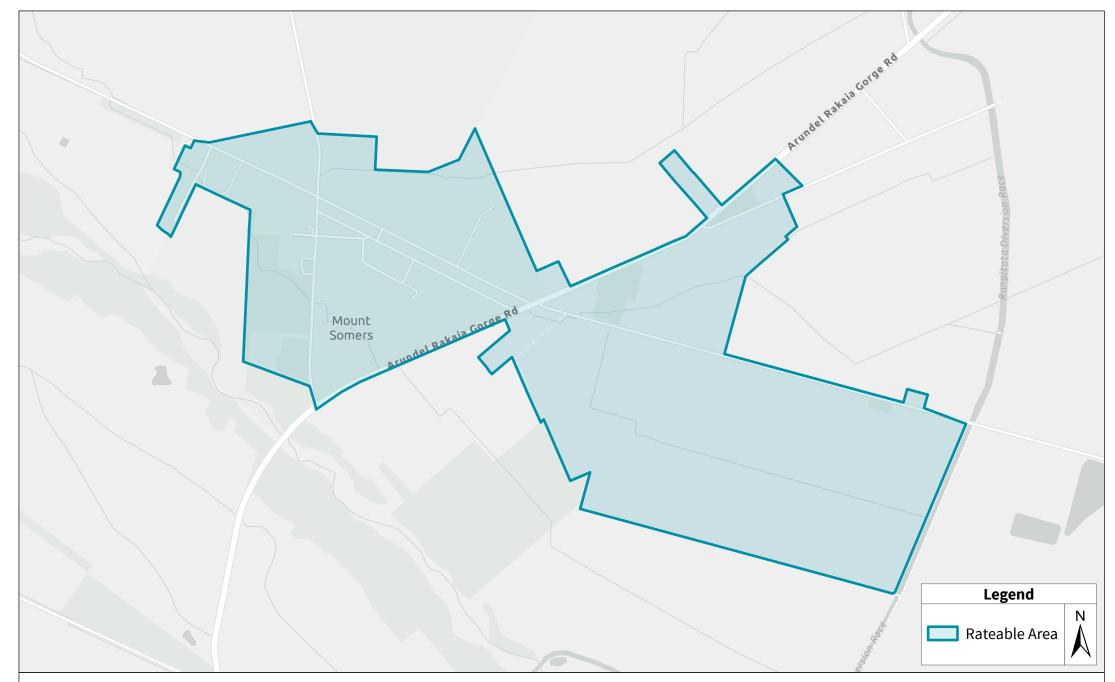
33





Rating Area Map Mayfield Waste Collection Rate D217MWstC Mayfield Waste Collection Disclaimer Note:

This map may contain information derived in part or wholly from sources other than Ashburton District Council. It is supplied in good faith but its accuracy or completeness is not guaranteed. This information is indicative only and must not be used for legal purposes.





Mt Somers Water Supply Rate D040MWSCon Mt Somers Water Supply Connected; D235MWSSer Mt Somers Water Supply Serviceable 35

Disclaimer Note:

This map may contain information derived in part or wholly from sources other than Ashburton District Council. It is supplied in good faith but its accuracy or completeness is not guaranteed. This information is indicative only and must not be used for legal purposes.

Service Layer Credits:





Rating Area Map Mt Somers Waste Collection Rate D042MtSWC Mt Somers Waste Collection Disclaimer Note:

This map may contain information derived in part or wholly from sources other than Ashburton District Council. It is supplied in good faith but its accuracy or completeness is not guaranteed. This information is indicative only and must not be used for legal purposes.